



Confederate Monument New Orleans' first Civil War memorial marks the mass grave of six hundred Confederate

Magnolia Walk at City

Park Avenue Entrance

#1 on map

Firemen's

**Monument** 

Erected by the

Firemen's Charitable

Association in 1887

as a memorial to the

courage and sacrifice of

New Orleans volunteer

firemen. Location: On

Magnolia Walk at City

Park Avenue Entrance

#2 on map



Michael J. McKay Tomb President, Firemen's Charitable & president (1921-1937). Location: On Magnolia



Benevolent Association Walk at City Park Avenue Entrance #4 on map




John Fitzpatrick Tomb Mayor of New

Orleans (1892-1896) and President of the







Benevolent **Protective Order of** Elks, Lodge #30

An ever-watchful elk atop a tumulus guards the burial crypts of fallen Elks. A clock centered in the pediment recalls the Elks' customary "Eleven O'Clock" toast to its absent brethren. Location: On Magnolia Walk at City Park Avenue Entrance #3 on map



**Abdiel Daily** Crossman Monument Mayor of New Orleans

(1846-1854). Location: On Violet between Hawthorne Walk and Magnolia Walk #6 on map



Isaac Newton Marks

President of Firemen's Charitable Association (1850-1891). Location: On Myrtle between Magnolia Walk and Hawthorne Walk #7 on map



William Plummer Benton

Brigadier General, brevetted Major General of U.S. Volunteers (March 1865). Location: On Violet between Magnolia Walk and Hawthorne Walk #8 on map



Warren Easton

Superintendent, Louisiana Education (1884-1888); Superintendent, New Orleans Public Schools (1888-1910).Location: On Mulberry between Cedar Walk and Aloe Walk #13 on map



**Young Marshall** Moody

Brigadier General, CSA. Location: Vault on Myrtle between Magnolia Walk and Hawthorne Walk #9 on map



#### **Marion Zinser**

Popular actress of stage, television, and major motion picture productions. Location: On Mistletoe between Magnolia Walk and Hawthorne Walk #14 on map



#### **Effingham Lawrence**

U.S. House of Representatives, Fortythird Congress. Location: On Locust between Hawthorne Walk and Cedar Walk #10 on map



#### **Jack Kramer**

MLB player, pitching for the St. Louis Browns when they shocked the baseball world by beating the New York Yankees to win the American League pennant in 1944. Location: On Willow between Magnolia Walk and Hawthorne Walk #15 on map



#### Thomas O'Connor

Chief, volunteer fire department administered by the Firemen's Charitable Association (1869-1891). Chief, NOFD (1891-1911). Location: On Cypress between Hawthorne Walk and Cedar Walk #11 on map



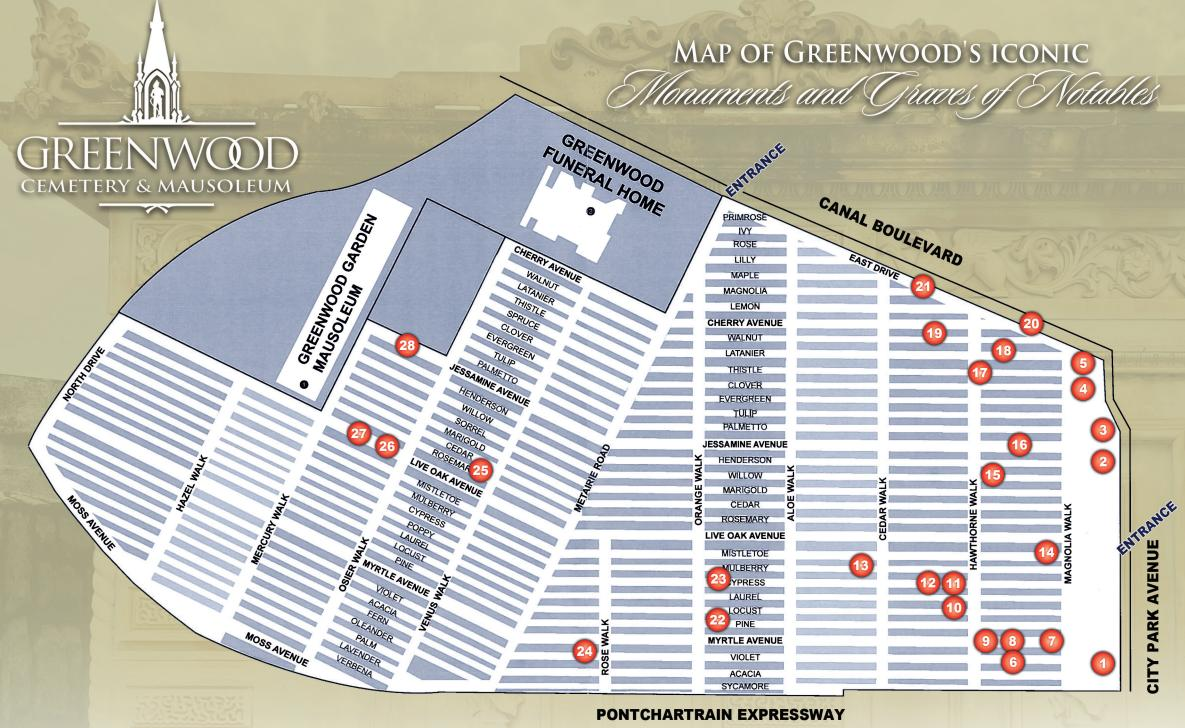
#### Joe Martina

The MLB pitcher Oyster Joe led the Washington Senators against the New York Giants to win the World Series in 1924. Location: On Jessamine Avenue between Magnolia Walk and Hawthorne Walk #16 on map



#### William Behan

Mayor of New Orleans (1882-1884). Location: On Cypress between Hawthorne Walk and Cedar Walk #12 on map



- 1 Confederate Monument
- 2 Firemen's Monument
- 3 Benevolent Order of Elks
- 4 Michael J. McKay
- 5 John Fitzpatrick
- 6 Abial Daily Crossman
  7 Isaac Newton Marks

- 8 William Plummer Benton
- 9 Young Marshall Moody
- **10** Effingham Lawrence
- 11 Thomas O'Connor
- 12 William J. Behan
- 13 Warren Easton
- 14 Marion Zinser

- 15 Jack Kramer
- 16 Joe Martina
- 17 Al Jurisich
- 18 John Kennedy Toole
- 19 Oral Hinckley Simpson
- **20** Police Mutual Benevolent Association
- 21 Emile Meyer

- **22** Thomas Moore Scott
- 23 Leon Joseph Roppolo
- 24 Ferdinand Luis Dunkley
- 25 George Bevan "Bo" Strickland
- 26 Harold J. "Hal" Bevan, Jr.
- 27 Sam Butera
- 28 Abel John "A.J." McNamara



Al Jurisich MLB player pitched for the 1944 worldchampion St. Louis Cardinals over the St. Louis Browns. Location: On Thistle between Hawthorne Walk and Cedar Walk #17 on map




**John Kennedy Toole** Awarded posthumously the 1981 Pulitzer Prize for his novel. "A Confederacy of Dunces." He was buried with his maternal grandfather, Paul A. Ducoing, Sr., a cardcarrying member of the Firemen's Charitable & Benevolent Association. Location: On Latanier between Magnolia Walk and Hawthorne Walk #18 on map



Simpson Governor, State of Louisiana (1926-1928); Lt. Governor (1924-1926); succeeded Henry L. Fuqua upon the governor's death; defeated for a full term as governor by Huey P. Long. Location: On Walnut between Hawthorne Walk and Cedar Walk #19 on map

**Oramel Hinckley** 



#### **Police Mutual Benevolent Association Tomb**

A stunning example of **Greenwood Cemetery** association tombs The beautiful pediment features a police officer's cap and badge between two reeds and fasces, the ancient Roman symbols of authority, justice, and unity. Location: At the intersection of Cherry Avenue and East Drive #20 on map



#### **Emile Mever**

Famous character actor featured in more than 60 films and 100 television episodes. He was best known for his roles in Paths of Glory (1957), Shane (1953), White Feather (1955), and Sweet Smell of Success (1957). Location: On Lemon between Hawthorne Walk and Cedar Walk #21 on map



**Thomas Moore** Scott Brigadier General, CSA. Location: On Pine between Aloe Walk and Cedar Walk #22 on map



#### Leon Joseph Roppolo

Jazz Musician and recording artist best known for performing with the New Orleans Rhythm Kings, who influenced young musicians like Benny Goodman. Location: On Pine between Metairie and Venus Walk #23 on map



## Harold J. "Hal"

Bevan, Jr. MLB third baseman who never made an error while playing for four major-league teams during three seasons. Debuted with the Boston Red Sox in 1952 and left the Major Leagues in 1961, playing for the Cincinnati Reds. Scouted for the Atlanta Braves at the time of his death. Location: Live Oak between Osier Walk and Mercury Walk #26 on map



#### **Ferdinand Luis Dunkley**

Internationally acclaimed composer and conductor. Dunkley Metairie Road



#24 on map



#### George Bevan "Bo" Strickland

MLB shortstop, second and third baseman, and coach. Played for the 1954 American League Pennantwinning Indians team and appeared in three games, recording nine bats during the World Series. Location: On Rosemary between Venus Walk and Osier Walk #25 on map



Sam Butera

Famous musician and

recording artist toured

with Tommy Dorsey

and New Orleans

trumpeter Al Hirt and helped Louis Prima's band featuring singer Keely Smith become one of Las Vegas' hottest acts. Location: On Live Oak Avenue between Osier Walk and Mercury Walk #27 on map



### McNamara U.S. District Court Judge, Eastern District of Louisiana (1982-

Abel John "A.J."

2011) Location: On Jessamine Avenue between Osier Walk and Mercury Walk #28 on map





# The Memorian The volunteer firemen of New Orleans

"Here, all good firemen who desire it are buried. Here repose the ashes of as brave a band of heroes as ever fought for home and fireside. Here rest the last remains of our brothers in the noble cause of charity. They have heard their last alarm. Never again will they 'man the brakes.' But their last moments on earth were passed with the full knowledge that their remains would repose in this beautiful city of the dead; that they would be escorted here with all the honors heroes receive."

#### - Hon. Lawrence O'Donnell,

Firemen's Monument dedication oration, 1887.

Share in the history and majesty of these hallowed grounds *Where Heroes Rest.* © Cemetery plots and tombs and mausoleum crypts and niches are readily available at affordable pricing. Contact us for details by phone at 504-482-8983 or online at greenwoodnola.com/contact.

Burial records and pictures of gravestones for nearly all Greenwood Cemetery & Mausoleum and Cypress Grove burials can be viewed online at greenwoodnola.com/burial-records.

Greenwood Cemetery & Mausoleum

Administrative Office

5190 Canal Boulevard, Suite 200

New Orleans, Louisiana 70124

Phone: 504-482-8983

Sales Office Phone: 504-486-6591